CBSE Class 3 EVS NCERT Solutions Chapter - 22 LEFT-RIGHT

Ο

SUCCESS

1. This is a picture with Ruchira in the centre. In this picture, draw-

S

EΡ

- A book behind Ruchira.
- An animal on Ruchira's right.
- A chair on Ruchira's left.
- A tree in front of ruchira.

Ans.

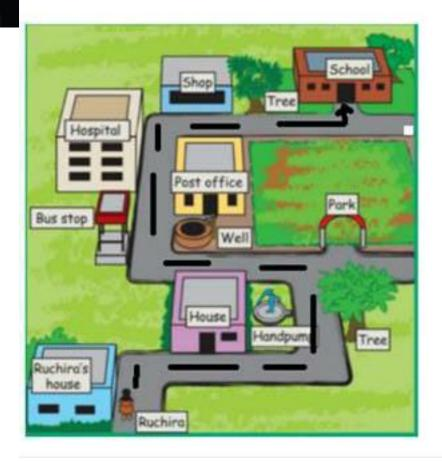


2. Guide Ruchira from home to school?

Find the school in the picture. Also find the way from Ruchira's home to her school. Now, with a coloured pencil trace the way from Ruchira's home to her school.

Ans.

## STUDY STUDIO




### 3. Which places will Ruchira find on her way from home to school? Write their names. Ans.

House, Handpump, Tree, Well, Bus stop, Post office, Hospital, Shop and Park.

#### 4. Which of these places will she find on her right and which places on her left?

Ans.

On her left C	n her right
Tree	Hand Pump
Well	House
Post Office	Bus stop



#### 5. How many times will Ruchira have to take a turn on her way from home to school? Ans.

Ο

SUCCESS

Six times.

#### 6. Can you tell why these symbols are used?

**Ans.** These symbols are used to recognize a particular place '+' sign shows that there is a hospital.

# 7. Which other signs can you see in your neighbourhood? Draw them and write what they indicate.

Ans.



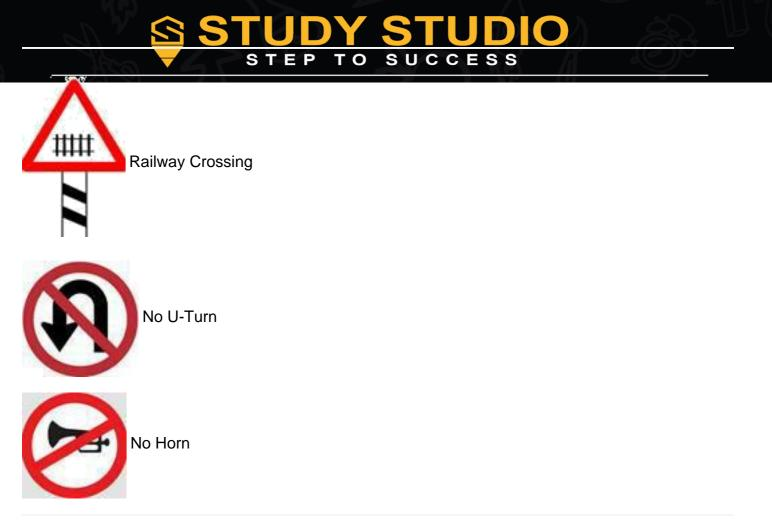
Cross road ahead.



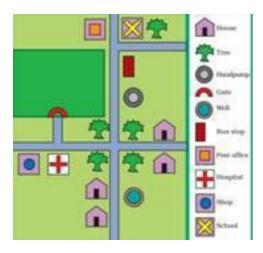
Men at work



School ahead



8. A list of symbols used in the map is given. Look carefully and write:



(a) How many houses are there in the map?

Ans. Four.

(b) How many shops are there in the map?

Ans. One.

(c) How many trees are there in the map?

SUCCESS

Ans. Five.

(d) How many pumps are there in the map?

Ans. One.

(e) Is the school closer to the post office or to the hospital?

STEP

ТΟ

Ans. Post office.

(f) What is near the bus stop?

Ans. Hand pump.

(g) Without the list of symbols could you have read the map.

Ans. No.